- Sokolac Town from the 14th century with the chapels of the Holy Trinity and St. Fabian and Sebastian from the late Romanesque period - Church of St. Vitus from the 14th century, one of the oldest sacral build-

- stone bridge across Gate - Jaruga stream in the centre of Brinje on the

old Josephine Road, more than 200 years of age Rokina bezdana Cave and Siničić Cave near Letinac village Fishing on Lake Brodić where a hunting home has been erected

Brinje Municipality, tourist information



Features of interest

5

– Ruins of Fortica, a Medieval rectangular fortification; one part of the fortification is arranged and open and named Mediterranean Garden Kava

 Mosaic gallery - Ruins of St. Karlo Boromejski (St. Charles Borromeo) from 1710 next to which there is a monument dedicated to Sime Starčević - author of the first grammar in the Croatian language

- Capuchin monastery with the painting of the Last Supper by Cristoforo Tasca and the parish church of St. Joseph built in 1712 during the time of

– Remains of the Church of St. Vitus from the 13th century (Drvišica - Vidovac)


Activities and events

– Walk along the 3 km Teresiana Trail that starts with Baška Oštarija 924m n/m with a wonderful view of the Adriatic - Alpine zone Dabarski kukovi (about 15 km from Karlobag): Visibaba/Agin

kuk, Čelina kuk and Rujičin kuk - Premužić Trail that begins in Baška Oštarija(54 km in length)

ternational Art Colony and Children's Art Colony at the beginning of August - Classical music concerts and culture and entertainment evenings entitled Karlobag Summer(July - September) – Karlobag Carnival January - February

Karlobag City Tourist Board



Features of interest

Velebit is the largest mountain range in Croatia, around 145 kilometres in length and 30 km in width, and spreading up to 10 km south

The value and beauty of nature on Velebit have long been acknowledged and the entire range was included in 1978 in the world network of biosphere reserves within the UNESCO programme of Man and the Biosphere (MAB) or Velebit is the ideal destination for all those who give the precedence to an active vacation and spending time outdoor. There are many marked mountain trails on Velebit. Along the entire mountain range there are more than 20 climber's lodgings, and shelters for the accommodation of mountaineers

The peaks of North and Central Velebit, from Zavižan to Baška Oštarija are connected by the 57km-long Premužić Trail named after its designer and builder Ante Premužić (1889 - 1979). It was built from 1930 to 1933. The trail is protected since 2009 as Croatian cultural heritage.

The entire mountain range area is a protected nature park, and North Velebit and Paklenica are national parks.

Activities and events

– a visit of the **Velebit** Botanical Gardens and a visit to Zavižan climber's odgings (1676 m above sea level) meteorological station and viewpoint from which a great number of Croatian islands can be seen , and, on clear days, even the coast of Italy

- cycling and mountain trails, **educational trails**, alpinism, caving, birdwatching, walking on Premužić Mountain Trail for visitors of all ages, photo safari of mountain endemic plants and wild animals – Up on Zavižan Cycling – end of June

"St. Anthony's in Krasno" celebration of the festivity of St. Anthony, patron saint of the parish of Krasno - mid June

Among the numerous events of traditional sports manifestations there is also the Traditional Products' Fair presenting products from local traditional crafts as well as culinary specialties of the Krasno region.

- the feast of the Assumption of the Blessed Virgin Mary -15 August

Velebit Nature Park Public Institution Gospić, Tel.: +385 (0)53 560-450 www.pp-velebit.hr

North Velebit National Park **Public Institution**

www.paklenica.hr

Krasno, Tel/Fax: +385 (0)53 665-380 www.np-sieverni-velebit.hr

Paklenica National Park Public Institution Starigrad-Paklenica, Starigrad-Paklenica, Tel.: +385 (0)23 369-155



Features of interest

– Novalja Town Museum with a rich ethnographic collection and a permanent exhibition

– Talijanova buža – an ancient subterranean water system built in the 1st century AD, in the Roman period, completely carved in stone, about 1 100 m in length and up to 70 cm in width, with the entrance from the museum and only the first part can be visited.

– the Caska region where lately researches of the Roman settlement Cissa have been intensified and according to legend it was destroyed by the earthquake in the 4th century.

- the Stomorica archaeological collection preserves numerous objects and remains of sacred buildings from the bygone past of Novalja - the Gothic Church of the Mother of God from Ružarija in the centre of the town.

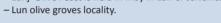
Activities and events

- Cycling Novalja - Lun - Novalja.

- Stogaj locality near Metajne for climbing enthusiasts

– Novalja Cultural Summer – begins on the eve of St. Anthony's – Novalja Day (the feast of St. Anthony, 13 June) and lasts till September

It consists of numerous cultural, art, entertainment and sports performances. - The exhibition of Pag sheep and cheese is held on the first weekend in July - Lunj Olive Feast is held in May in Lun or Jakišnica







–Zrće (Blue flag), the most beautiful and world known beach at 1.5 km from Novalja – with disco clubs and many café bars for all-day and night

- Planjka (Trinćel) is situated to the north of Novalja (blue flag),

– Straško (blue flag) with a campsite bearing the same name and south of Novalja. - Braničevica is situated right next to Straško.

- Caska is situated east of Novalja, in the cove bearing the same name

Novalja City Tourist Board

Stara Novalja Tourist Board

www.tz-novalia.hr



rented in the PZ Lovinac building. The entire area is connected by four cycling trails.

Velebit peaks: Sveto brdo (1753 m above sea level) and Babin vrh (1744 m above sea level) and the natural (karst) and artificial lakes Štikada and Sveti Rok, then the Japodine ruins: Cvituša and Rukavinska ruins, Turska kula in Vranik, Zdunić kula in Smokrić from 1744, Travić Mill from the

– The Lika Museum with a permanent ethnography setup is situated in a

– Nikola Tesla Memorial Centre in Smiljani with the native home of the

The memorial centre of the great Croatian historian, politician and

at the foot of the Velebit range, team building programmes, stimulating

Likanale, Lika Art Annals has been gathering renowned painters

Autumn in Lika – an exhibition of tradition and autochtonism of the

Lika-Seni County taking place in Gospić at the beginning of October

Moto meeting of Crazy Wolfs Moto Club, bikers' meeting, a 3-day

numerous cycling trails, rocks for sports climbing, hunting and fishing /

boat at remote control which was made by Tesla in 1898.



The main attractions are Grabovača Cave Park, Fort Frankopan / Old Town Perušić Tower and the church of the Sublime Holy Cross offering a lovely

view of the whole locality, the Lika River and Lake Krušćica, Kosin stone

bridge from the 16th cent, Czar fir tree – the biggest fir tree in Europe

and the biggest on Velebit, archaeological site Pisani kamen – the first

known international arbitration, archaeological site Kosinjska printing

house – the first printing house in the Slavic South. Besides walking, hik-

ing, cycling, kayak and other types of outdoor recreation, in the summer

months one can bathe in the Lika River or raft on Lake Kruščica. Hunting

is permitted in the nearby hunting grounds if in possession of a licence as

Features of interest

well as fishing in the Lika River.

Grabovača Cave Park Public Institute

Perušić Tourist Board

www.tz-perusic.hr

Features of interest

locality of Veliki Žitnik

Activities and events

programmes, forest adrenalin park

by notable domestic and international musicians.

sculptors, graphic artists and ceramicists since 1966.

special traditional building



Features of interest

- Nehaj Fortress, built in the mid 15th century, the symbol of the city of Senj and an entire epoch of Croatian and European history – The Cathedral of the Assumption of the Holy Virgin Mary, the most notable religious and cultural monument in Senj city, built in the 12th century - The Church of St. Mary of Arta, a votive church of sailors from Senj, ship models, situated in Poets' Park

– The town walls with towers (Lipica Tower, Leonova Tower, Šabac, Trybenad) – The Great Gate, the end of the Josephine Road and entrance into the city – The city museum is in the palace belonging to the Vukasović family Remains of the Senj Tablet dating from around 1100 and written in

- Uskočka Street and Cilnica Square, an example of Medieval architecture – Sundial built on the Adriatic Highway, in the northern part of the city – Zavratnica, a cove on the road from Senj to Karlobag, 1 km from Jablanac

Activities and events

– Mardi Senj, the oldest carnival manifestation in Croatia which has been taking place for over 350 years: January, February

time Nehaj Fortress was built: July - Sambastico - Samba Festival in Senj: July

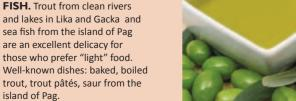
– Senj North Adriatic Dalmatian Harmony Singing Groups' Festival: July Sailing regatta and Fisherman's Feast in July

Senj Concert Evenings: July, August

– International Senj Summer Carnival: August - Homemade is the best-fair of traditional products, August

Senj City Tourist Board







OLIVE OIL. An unavoidable and most used seasoning of the coastal and island regions. People are all the more engaged in olive growing, and olive oil is daily present at tables as seasoning for fish and seafood dishes and various cooked and fresh



Features of interest

lamb are well-known for their taste and odour. In accordance with tradition they are prepared on an open fire or in a pot mixed with various types of meat. Well-known dishes: spit-roasted lamb, kalja or oiled lamb, Lika pot.

SHEEP. The Lika and Pag




CHEESE. Sheep, cow and goat milk from grassy Lika to the macchia on the island of Pag give various types of cheese and they are used in the preparation of different varieties of salty and sweet delicacies. Well-known cheese: škripavac, basa from Lika, Krasnarski, Pag cheese



the main food that is most often used in preparing Lika dishes. Well-known dishes: potatoes with bacon or ižmari, potatoes in all sauces, popečci, baked potato halves







GETTING OFF THE HIGHWAY

D DISCOVERING THE REGION

The brochure "10+1 reasons..." can be ordered at the Lika-Senj

County Tourist Board or seen at tourist fairs

Lika-Senj County Tourist Board

12Budačka, 53000 Gospić

INFO:



- Uskok Days Manifestation, a remake of the events and customs from the

Features of interest The town of Otočac is the centre of the Gacka region, one of the oldest

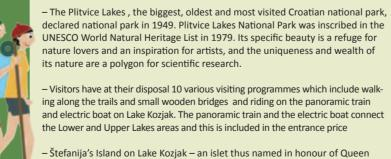
localities with inhabitants of Croatian nationality which sprang on the natural island in the middle of the Gacka River - the Gacka Museum in the centre of the town has a rich ethnographic and

archaeological collection (visits every week day from 8am to 3 pm). – Mlinice on Majerovo vrilo in Sinac from which flows the Sinačka pučina, the biggest right tributary of the Gacka River - the Gacka River has more than three sources, and the biggest is Tonković

vrilo on the southeastern edge of the Gacka Valley – the Mother of God from Karmela shrine - Kuterevo

- cycling trails in the Gacka River Valley and along the villages at the foot of Velebit, walking trails: Humac-Gacka, marked ountain trail: Otočac – Zavižan, sports fishing on the Gacka River - County Folklore Parade, Barkanova Cycling, cho ethno Gacka, Advent in Otočac

Otočac Tourist Board www.tz-otocac.hr



Štefanija, Medvjeđak Mountain Trail arranged and marked trail that leads to

the peaks of Oštri Medvjeđak (889 m above sea level, Tupi Medvjeđak (868 m

ve sea level and Turčić (801 m above sea level)

Mlin vodenica Špoljarić is situated in the village of Korana. It is a traditional commercial building and a cultural heritage building exhibiting the old fashion of grinding wheat.

canyon above the trail that leads to Lake Kaluđerovac. Education and recreation trails: Čorkova Cove and Plitvica Cycling and mountain trails in Plitvice Lakes National Park and surroundings

- Šupljara is a cove situated along the eastern edge of the Lower Lakes, in a limestone

Plitvice Lakes National Park Reservations and questions

> www.np-plitvicka-jezera.hr Plitvice Lakes - Korenica Tourist Board www.tzplitvice.hr

angling

Gospić City Tourist Board www.tz-gospic.hr Nikola Tesla Memorial Centre www.mcnikolatesla.hr

in Gospić for Gospić Day on 22 July

manifestation held in August in Gospić

